

Privacy and GIS

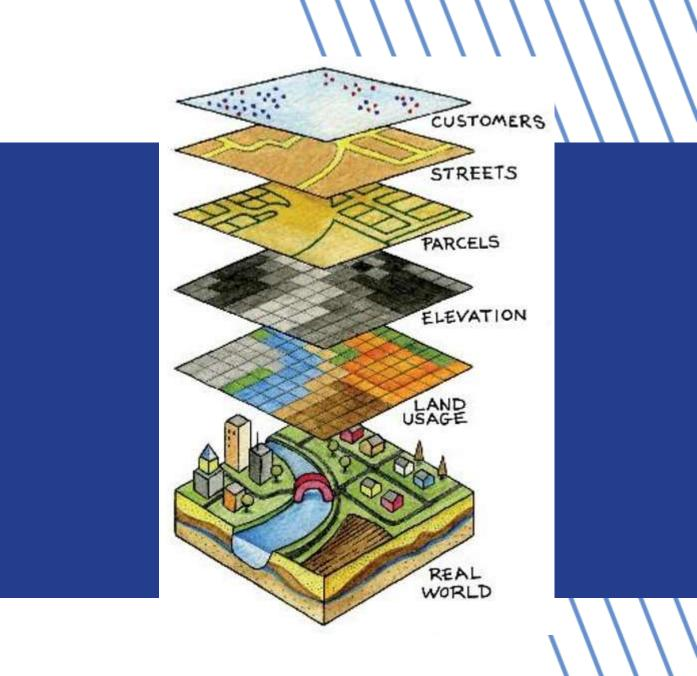


Mission:

The mission for the WaTech Geospatial Program is to ensure that all agencies can use and access geographic information when making business decisions.



What is GIS?





What does GIS look like?



Humpback whale

Northern Elephant seal

Other

Killer whale - Transient

Killer whale - Southern Resident

Steller sea lion

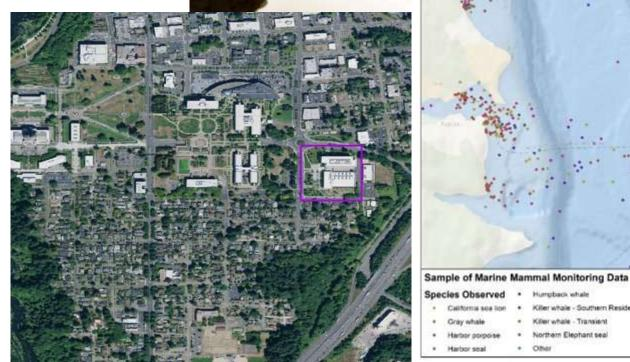
Unidentified Pinniped

Unidentified Small Whale

.

Unidentified Dolphin/Porpoise

Unidentified Large Whale





Adding geographic perspective to what we already have

County	Civilian Labor Force	Employment	Unemployment	Unemployment Rate	Date
Adams	8,512	7,849	663	7.8%	12/31/17
Asotin	10,408	9,936	472	4.5%	12/31/17
Benton	96,357	90,454	5,903	6.1%	12/31/17
Chelan	42,423	40,032	2,391	5.6%	12/31/17
Clallam	28,334	26,351	1,983	7.0%	12/31/17
Clark	230,626	219,094	11,532	5.0%	12/31/17
Columbia	1,784	1,679	105	5.9%	12/31/17
Cowlitz	46,206	43,286	2,920	6.3%	12/31/17
Douglas	20,056	18,741	1,315	6.6%	12/31/17
Ferry	2,567	2,204	363	14.1%	12/31/1
Franklin	39,264	36,126	3,138	8.0%	12/31/1
Garfield	958			rey o	1
Grant	43,110	1. 法法法法	S SU	rey o	I tert
Grays Harbor	28,470	The state	Duncan	N	hatcom
sland	34,821			1	
lefferson	12,156	A DALERY	Sar	Juan	
King	1,233,428	Victoria Skagit			
Kitsap	121,609		Stra		
Kittitas	21,886	<	Carlo Carlo Carlo	Island	
Klickitat	9,861		Clallam	1 E	Snohomish
Lewis	33,799	and the second			
Lincoln	4,899		Jefferson		-
Mason	24,123	9		Kitsap	
Okanogan	18,884			- /	King
Pacific	8,294		Maso	a ducini	
Pend Oreille	4,834		74210		
Pierce	429,251	G	rays Harbor	Pie	rce
San Juan	7,937			hurston	
Skagit	59,715				-
Skamania	5,290				
Snohomish	420,592		Pacific	Lewis	
Spokane	243,030				-
Stevens	18,451		Wahkiakum	minutes	
Thurston	137,080		AT .	Cowlitz	
in a contraction of the second	A CONTRACTOR OF A CONTRACTOR O			Sk	amania :
Wahkiakum	1,301			A CONTRACTOR OF THE OWNER OWNER OWNER OF THE OWNER OWNE	





Geography is very personal.





LiDAR.

Updated hydrography.

Current Initiatives at the State.

Sharing sensitive GIS Data.

Land cover data.

Imagery.

Mapping money.

Equity.



WaTech GEOSPATIAL PROGRAM

Centralizing and integrating with other IT systems to improve decision making.

> We coordinate with Local Government State Government Federal Government Tribal Government

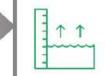
OUTCOMES FOR RESIDENTS

GEOPORTAL.COM

Providing one source of geospatial data.



Better protection for sensitive plant and animal habitats.



Climate resiliency of where sea level rise is expected.



Enhanced economic recovery following natural disasters due to better location of insurance coverage.



Improved EV charging stations placements. **WAMAS** Consistent Addressing Across state agencies.



Internet connectivity is supplied to places that need it, by evaluating broadband access.



Residents are able to be matched with their legislative representatives based on address.



Social services provided to areas where they are needed.



Commerce/ DOH -EmPower

Use Cases for Geoportal 2.0

WSDOT/ DOH - Critical Aquifer Recharge

DFW - PHS

DNR – Natural Heritage

DAHP - Archaeology

OSPI – bus stops



Seagrass

Machine learning – land cover

Al and GIS

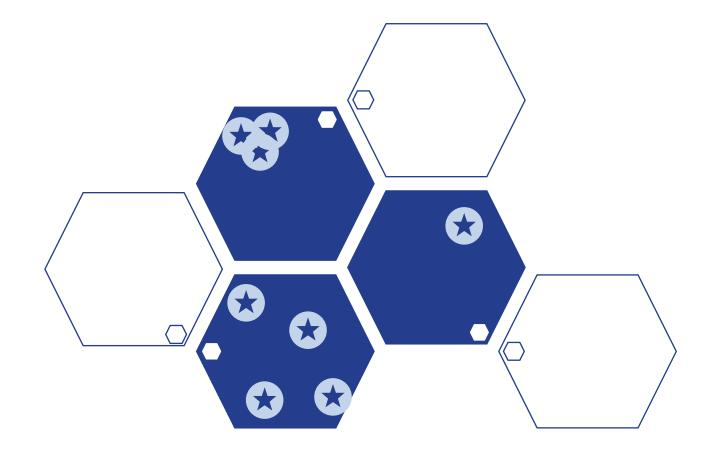
Wildfires – lightning strike predictions

Imagery – oblique and orthophotos

-find example from Commerce report



Anonymizing data geographically:





GIS is connected government.





Questions & Joanne.Markert@watech.wa.gov answers.

GIS Day - Wednesday November 15th 9:00-4:00 Fully hybrid.

https://geo.wa.gov/pages/washington-state-joint-agency-gis-day